

Schedule C

# State Agricultural Development Committee Agricultural Development Action Report May 28, 2020

Approvals April 23, 2020 through May 11, 2020

#### Soil & Water Conservation Cost Share Grants

#### . Heaven Sent Farm, LLC . (Paul & Barb Shinn)

Project Type: Terrace System

Underground Outlet, Critical Area Planting

Rock Lined Waterway or Outlet

ACRES: 106.598

Location: Burlington County, Springfield Township

Preservation Date: May 09, 1990 Maximum Eligibility: \$37,304.34

Cost Share Requested: \$11,217.99 Cost Share Provided: \$11,217.99

Expiration Date: May 09, 2022



#### . Johnsons Family Farmland

ACRES 309.084

Project Type: Irrigation system Water Well, Pumping Plants

Location: Burlington County, Springfield Township

Preservation Date: April 18, 1997 Maximum Eligibility: \$60,908.40 Cost Share Requested: \$16,588.52 Cost Share Provided: \$16,588.52 Expiration Date: April 18, 2021



# State Agricultural Development Committee Agricultural Development Action Report May 28, 2020

Approvals April 23, 2020 through May 11, 2020

Joseph Savastano ACRES 26.436

Project Type: Irrigation system Irrigation Pipeline, Microirrigation

Location: Burlington County, Mansfield Township

Preservation Date January 17, 2007
Maximum Eligibility \$5,961.16
Cost Share Requested \$14,854.83
Cost Share Provided: \$5,961.16
(Cost-Share is limited by land eligibility

and prior obligations in 03-0204-EP-01) Expiration Date: January 17, 2023



Sorbello, Thomas and Marie (ZRH Farms, LLC.)

ACRES 167.884

Project Type: Irrigation system

Center Pivot

Location: Gloucester County, South Harrison

& Woolwich

Preservation Date November 16, 2009

Maximum Eligibility \$46,788.40
Cost Share Requested \$126,843.83
Cost Share Provided: \$46,788.40
(Cost-Share is limited by land eligibility)
Expiration Date: November 16, 2025



### Agricultural Development Action Report May 28, 2020

Approvals April 23, 2020 through May 11, 2020

Schedule C

#### . WE Farms, LLC.

ACRES 130.620

Project Type: 2:90-2.23 - Irrigation system

Center Pivot

Location: Gloucester County, Elk Township

Preservation Date: May 25, 2001
Maximum Eligibility: \$43,062.00
Cost Share Requested: \$67,432.50
Cost Share Provided: \$43,062.00
(Cost-Share is limited by land eligibility)

Expiration Date May 25, 2025



#### . WE Farms, LLC.

ACRES 56.701

Project Type: Irrigation system

Center Pivot

Location: Gloucester, Franklin Township Preservation Date: April 28, 2011 Maximum Eligibility: \$31,340.20 Cost Share Requested: \$53,856.38 Cost Share Provided: \$31,340.20 (Cost-Share is limited by land eligibility) Expiration Date: April 28, 2027



Schedule C

## State Agricultural Development Committee Agricultural Development Action Report May 28, 2020

Approvals April 23, 2020 through May 11, 2020

WE Farms, LLC. ACRES 63.741

Project Type: Irrigation system

Center Pivot

Location: Gloucester County, Franklin Township

Preservation Date April 28, 2011
Maximum Eligibility \$32,748.20
Cost Share Requested \$73,159.88
Cost Share Provided: \$32,748.20
(Cost-Share is limited by land eligibility)
Expiration Date: April 28, 2027



### Fulper Farms, LLC

ACRES 86.818

Project Type: Underground drainage system

Subsurface drain and outlet

Location: Hunterdon County, West Amwell

Preservation Date September 30, 2005 Maximum Eligibility \$37,363.60

Cost Share Requested \$15,095.03

Cost Share Provided: \$15,095.03

Expiration: September 30, 2021



# State Agricultural Development Committee Agricultural Development Action Report May 28, 2020

Approvals April 23, 2020 through May 11, 2020

Wright, Robert C and Constance ACRES 47.188

Project Type: Underground drainage system

Subsurface drain

Location: Monmouth County, Upper Freehold

Preservation Date March 06, 2017
Maximum Eligibility \$28,312.80
Cost Share Requested \$10,411.25
Cost Share Provided: \$10,411.25
Expiration Date: March 06, 2025



Daniel O & Janet Lynn Farrand (Alstede Farms, LLC)
ACRES 59.04

Project Type: Irrigation system (Pump & Well)
Pumping Plant, Irrigation Pipeline, Well
Location: Morris County, Washington
Preservation Date June 23, 1989
Maximum Eligibility \$31,807.20
Cost Share Requested \$62,176.15
Cost Share Provided: \$31,807.20
(Cost- is limited by land eligibility)
Expiration Date: June 23, 2021



#### Agricultural Development Action Report May 28, 2020

Approvals April 23, 2020 through May 11, 2020

Daniel O & Janet Lynn Farrand (Alstede Farms, LLC)

Farm Acres: 77.468

Project Type: Irrigation system Pump, Irrigation pipeline

Location: Morris County, Washington
Preservation Date July 11, 1989
Maximum Eligibility \$35,493.60
Cost Share Requested \$67,245.95
Cost Share Provided: \$35,493.60
(Cost-Share is limited by land eligibility)
Expiration Date: July 11, 2021



#### **Deer Fencing Cost Share Grants**

. Daniel O. Farrand - Middle Valley #1 Location: Morris County, Washington Twp.

Linear Feet: 8,560' Total Fence Cost: \$71,520 Cost Share Provided: \$15,493.60



Daniel O. Farrand - Middle Valley #2 Location: Morris County, Washington Twp. Linear Feet: 4,050' Total Fence Cost: \$40,320

Cost Share Provided: \$11,807.20



#### State Agricultural Development Committee Agricultural Development Action Report May 28, 2020

Approvals April 23, 2020 through May 11, 2020

John & Matt Peterson - Peterson Farm Location: Hunterdon County, Flemington

Linear Feet: 4,250'

Total Fence Cost: \$29,465.57 Cost Share Provided: \$14,732.79



. Scott Morgan – Morganics Family Farm Location: Hunterdon County, Flemington Linear Feet: 5,600' Total Fence Cost: \$21,194.94 (materials only)

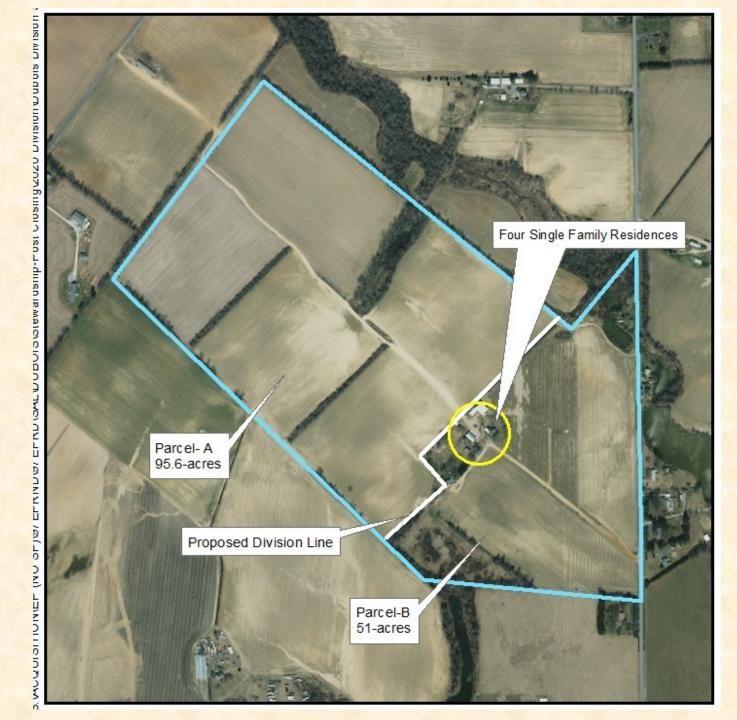
Cost Share Provided: \$8,219.00



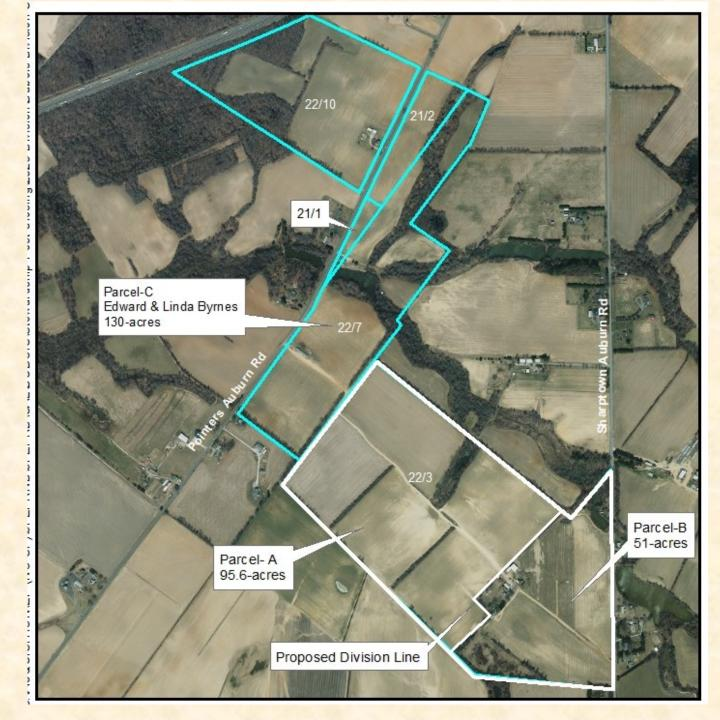
. Kurt Alstede - Alstede Farms LLC Location: Morris County, Chester Linear Feet: 5,640' Total Fence Cost: \$67,680 Cost Share Provided: \$20,000




### Dubois Farm Subdivision Schedule A



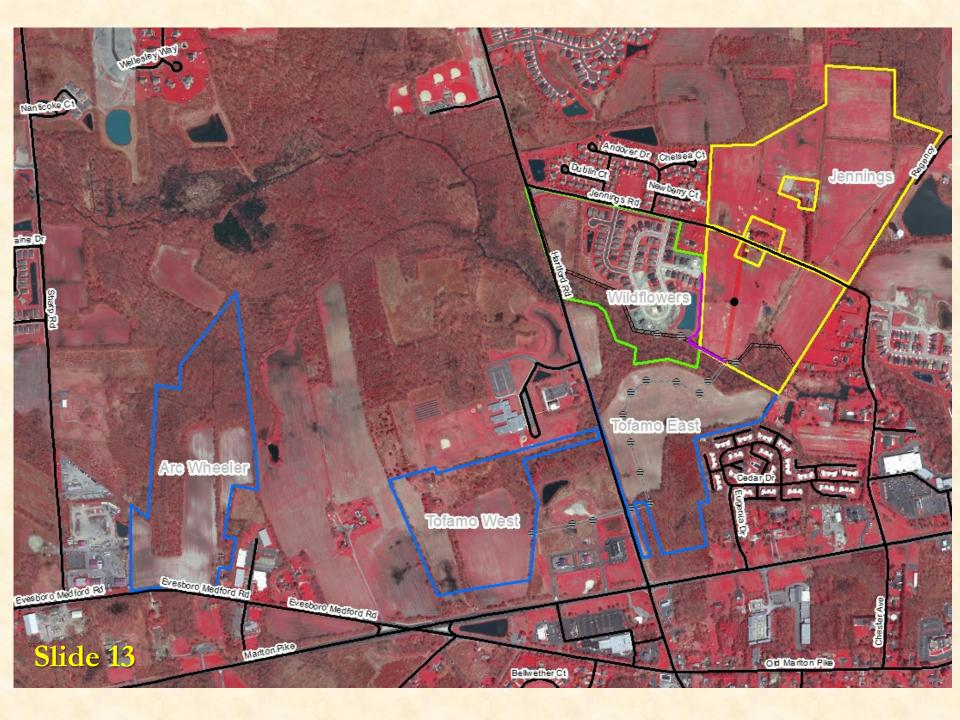
### Dubois Farm Subdivision Schedule B

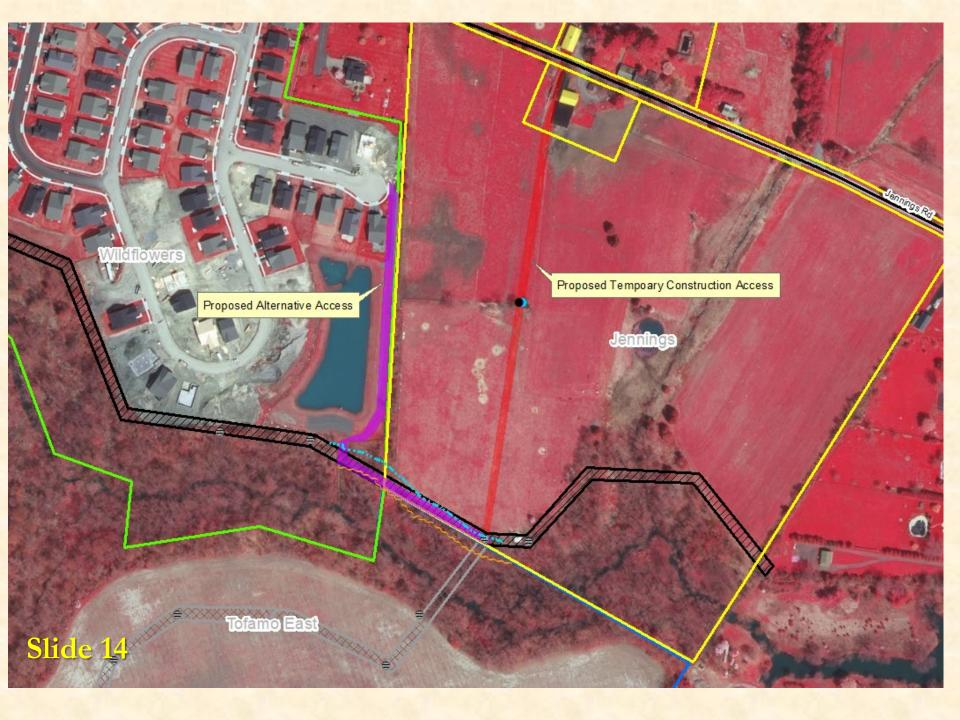












### Jennings Farm Schedule A



Proposed Temporary Construction Access

Slide 16

Proposed Temporary Construction Access Slide 17

### Proposed Temporary Construction Access



Slide 18

### Proposed Temporary Construction Access

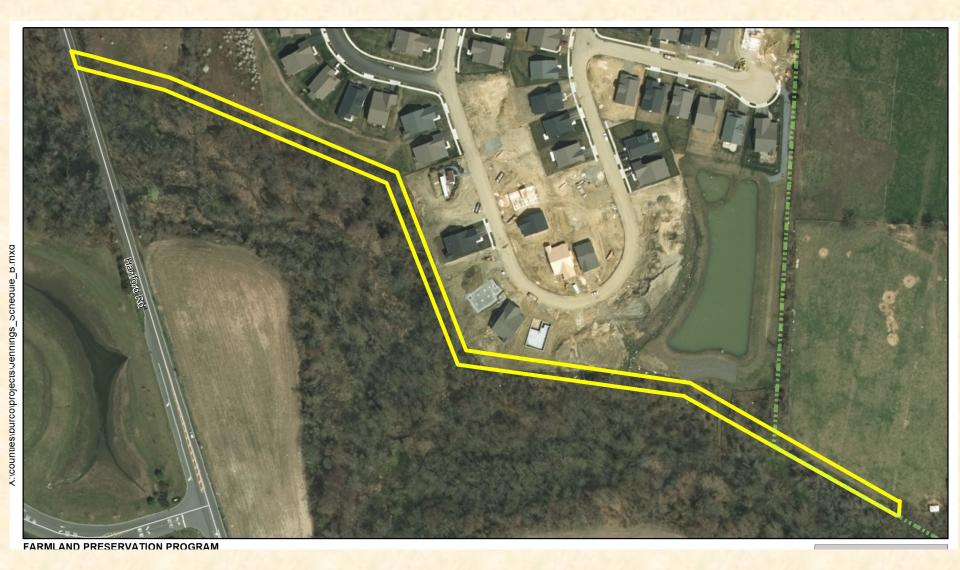


# Approximate Location of Existing Sanitary Easement and Proposed Interconnection



Slide 20

# Jennings Farm Schedule B



Slide 21

### Jennings farm Schedule C



FARMLAND PRESERVATION PROGRAM

# Jennings Farm Schedule D





Slide 24




Slide 25



Slide 26

Slide 27



Slide 28



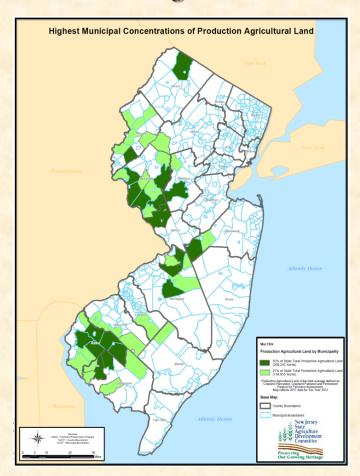
Slide 29

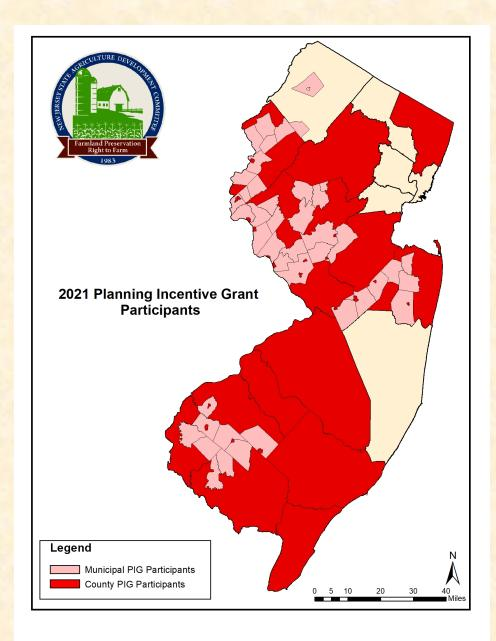
### Assumed Emerald Ash Borer Damage



Slide 30

SADC
2021 Planning Incentive Grant
Program





#### Statewide Farmland Totals:

2017 US Census of Agriculture

• Land in Farms = 734,084 ac.

2017/'18 Farmland Assessment

• Total for Ag. Use = 953,442

### PIG Totals (Schedule A):

#### County PIGs:

- 18 Counties
- 5,073 Targeted Farms
- 223,620 Targeted Acres
- Estimated Cost = \$2.037 Billion

#### Municipal PIGs:

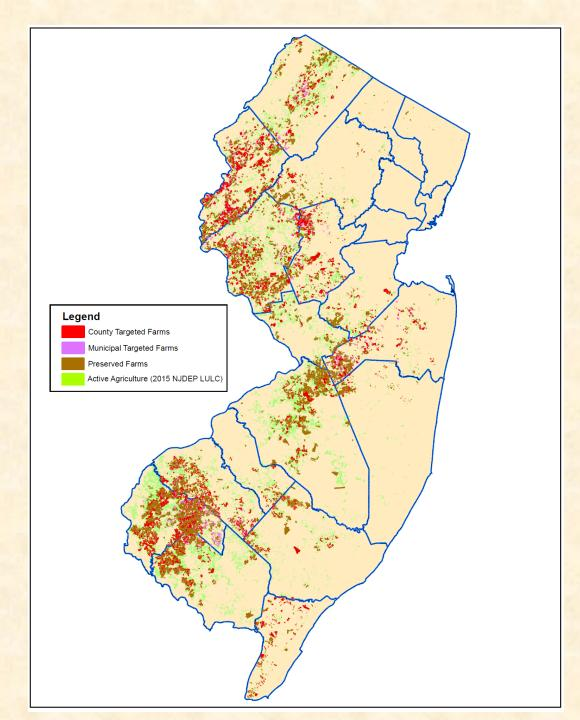
- 45 Municipalities
- 2,336 Targeted Farms
- 101,798 Targeted Acres
- Estimated Cost = \$1.175 Billion

Total Targeted Acreage = 325,418 ac.

Approx. Co. & Mun. PIG Target Farm Overlap = 19% or 61,829 ac.

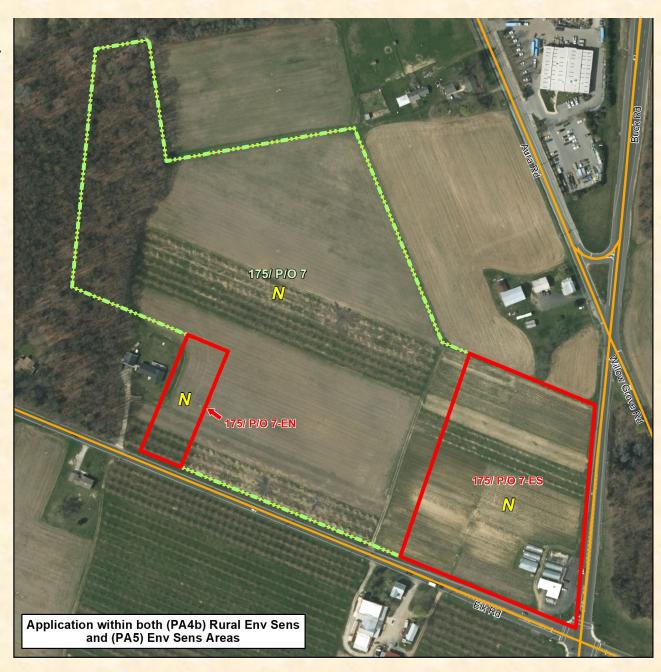
Total Est. Targeted Acreage = 263,589 ac.

### Slide 32

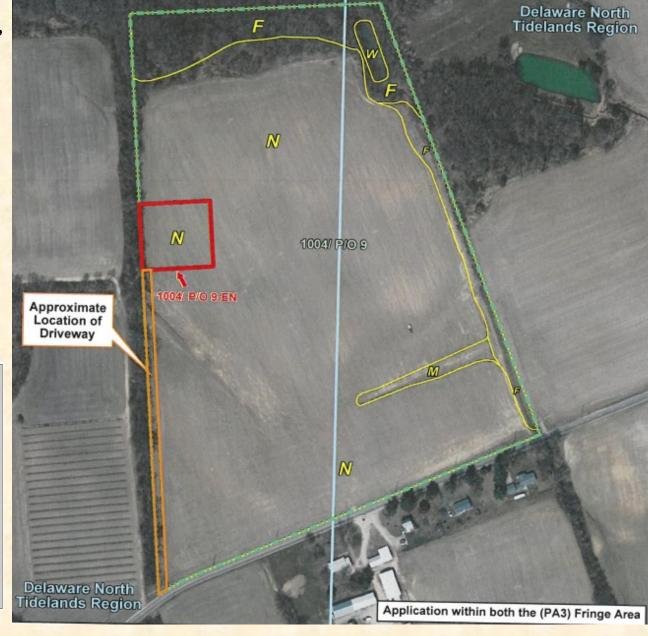


Daniel & Kathleen Haynicz
19.753ac in Elk Twp, Gloucester Co.
84% in corn, vegetable & fruit
1 ac nonseverable exception
6.5 ac severable exception





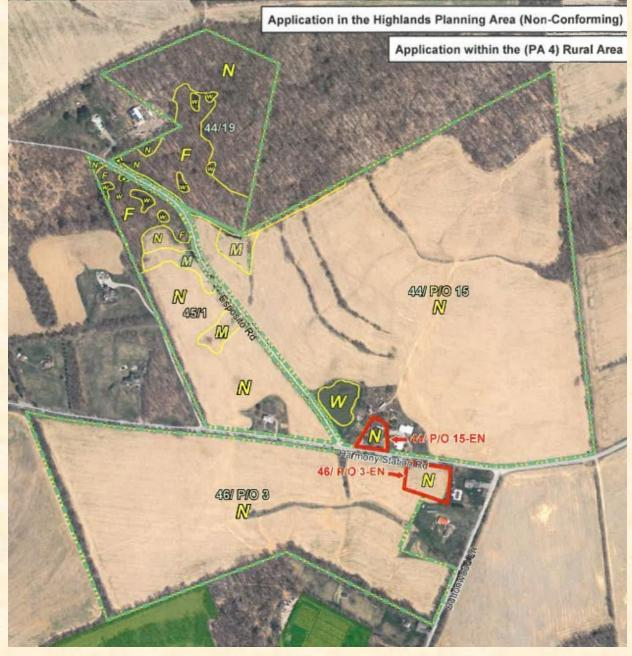
Kathleen Aders Racite
35.738ac in East Greenwich Twp,
Gloucester County
87% in barley production
1 ac nonseverable exception





James McLain
139.3 ac in Harmony Twp,
Warren County
77% in soybeans
2 existing single family residences
1 ac nonseverable exception
0.5 ac nonseverable for flexibility of use





Brook Hollow Winery
11.7ac in Knowlton Twp,
Warren County
86% in grapes
3.5 ac for flexibility of use
No single family residential
opportunities





Matthew, Robert &
Sharon Santini
56 ac in Franklin Twp,
Warren County
100% in corn
1.5 ac non-severable exception



